





Legend

Rockwood CIP Area

Rural Employment CIP Area (Official Plan Designation)

Township Limits

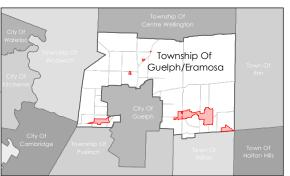
1:90,000 (At original document size of 11x17)

Notes

1. Coordinate System: NAD 1983 UTM Zone 17N

2. Base features produced under license with the Ontario Ministry of Natural Resources and Forestry © Queen's Printer for Ontario, 2016.

3. This is not survey data. Cannot be reproduced in any part without prior consentfrom the County of Wellington. County of Wellington - © 2017.



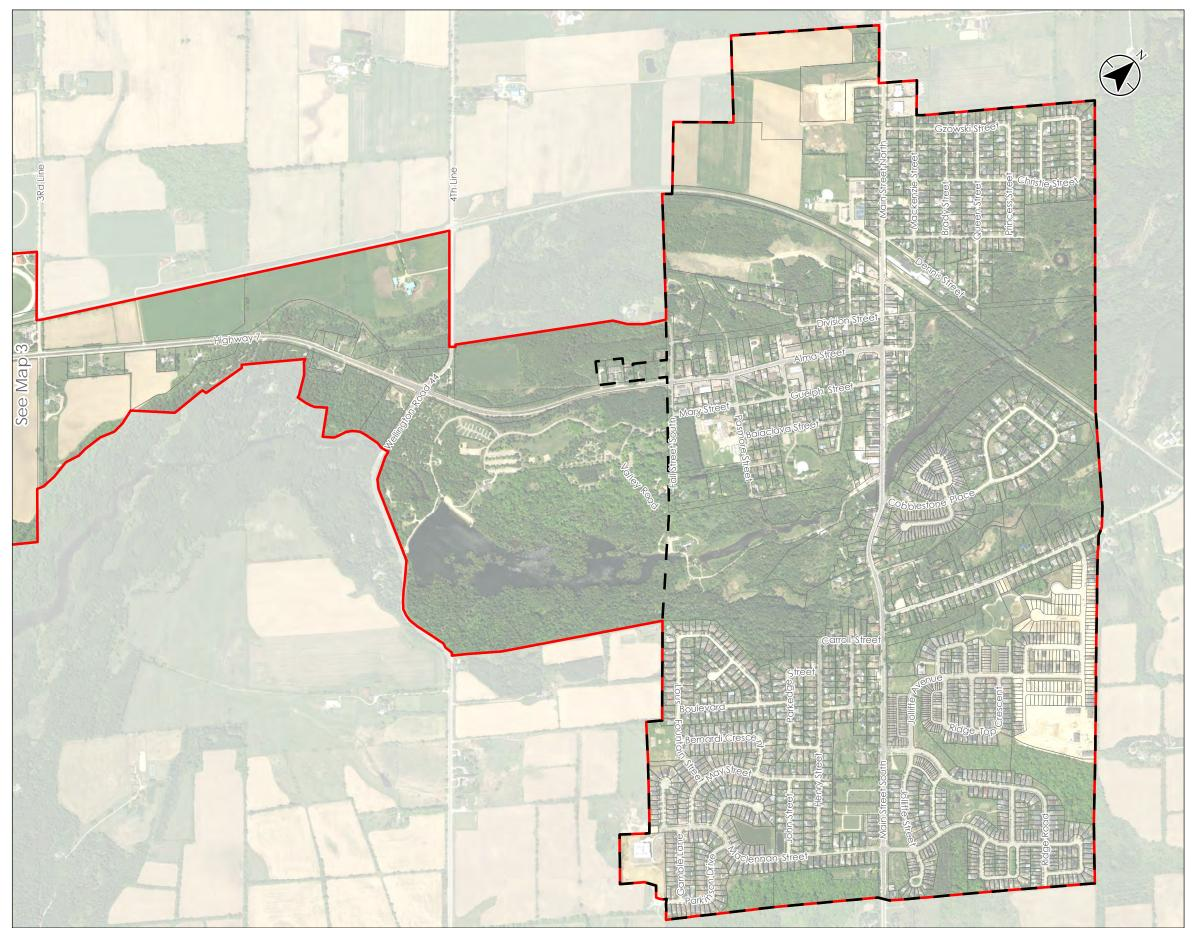
Project Location Wellington County

161413627 REVA Prepared by ABC on 2018-05-08 Independent Review by NER on 2018-05-08

Client/Project TOWNSHIP OF GUELPH/ERAMOSA COMMUNITY IMPROVEMENT PROJECT TOWNSHIP OF GUELPH/ERAMOSA

Figure No.

Community Improvement Project Areas Township Of Guelph/Eramosa







Legend

Rockwood CIP Area

Rockwood Town Limits

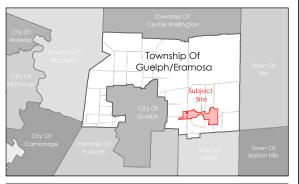
100 200 300 400 500 1:12,000 (At original document size of 11x17)

- Notes

 1. Coordinate System: NAD 1983 UTM Zone 17N

 2. Base features produced under license with the Ontario Ministry of Natural Resources and Forestry @ Queen's Printer for Ontario, 2016.

 3. This is not survey data. Cannot be reproduced in any part without prior consentfrom the County of Wellington. County of Wellington © 2017.



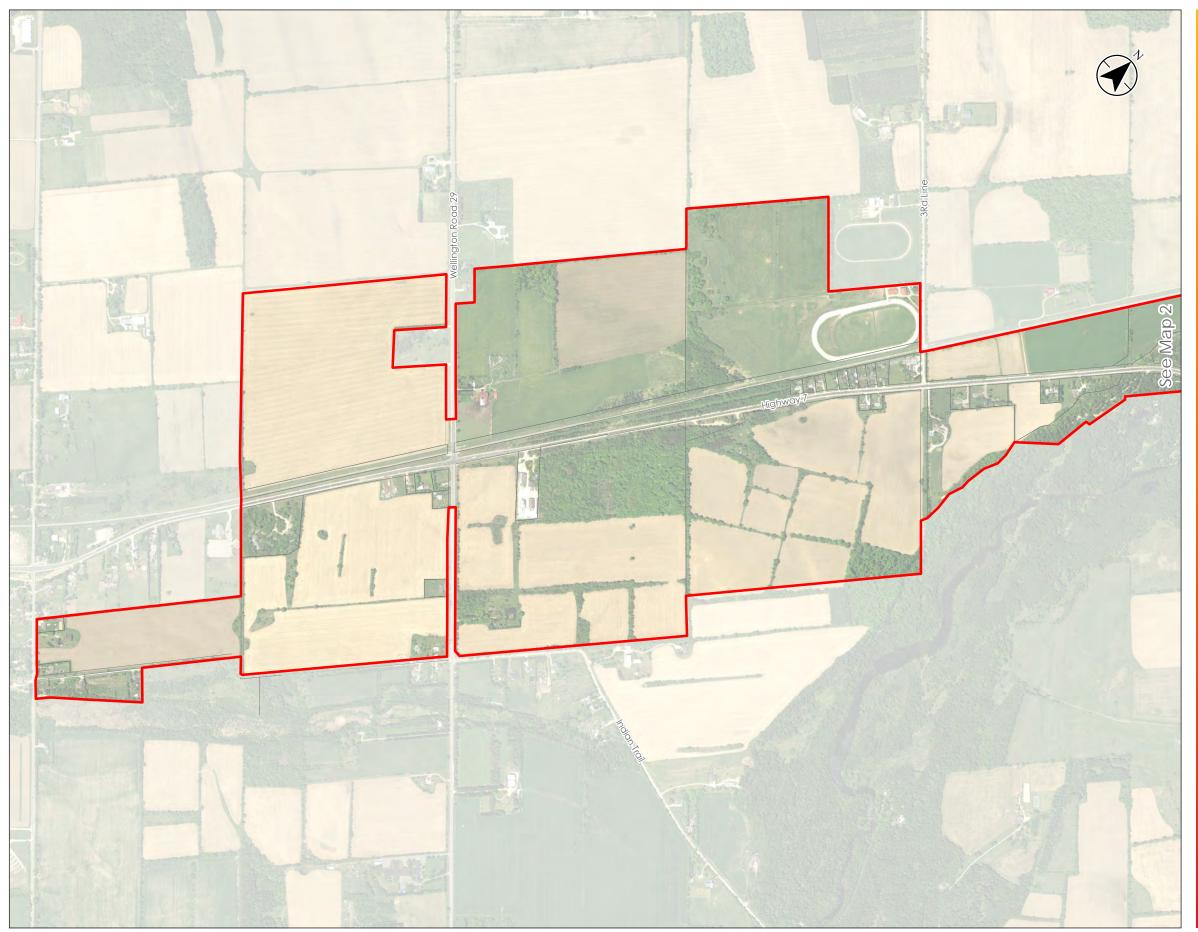
Project Location Wellington County

161413627 REVA Prepared by ABC on 2018-05-08 Independent Review by NER on 2018-05-08

Client/Project
TOWNSHIP OF GUELPH/ERAMOSA COMMUNITY IMPROVEMENT PROJECT TOWNSHIP OF GUELPH/ERAMOSA

Figure No.

Community Improvement Project Areas Rockwood







Legend

Rockwood CIP Area

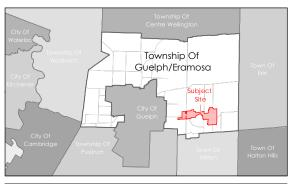
0 100 200 300 400 500 1:12,000 (At original document size of 11x17)

- NOTES

 1. Coordinate System: NAD 1983 UTM Zone 17N

 2. Base features produced under license with the Ontario Ministry of Natural Resources and Forestry © Queen's Printer for Ontario, 2016.

 3. This is not survey data. Cannot be reproduced in any part without prior consentfrom the County of Wellington. County of Wellington © 2017.



Project Location Wellington County

161413627 REVA Prepared by ABC on 2018-05-08 Independent Review by NER on 2018-05-08

TOWNSHIP OF GUELPH/ERAMOSA COMMUNITY IMPROVEMENT PROJECT TOWNSHIP OF GUELPH/ERAMOSA

Figure No.

3

Community Improvement Project Areas Highway 7 West of Rockwood

laimer: Stantec assumes no responsibility for data supplied in electronic format. The recipient accepts full responsibility for verifying the accuracy and completeness of the data. The recipient releases Stantec, its officers, employees, consultants and agents, from any and all claims arising in any way from the content or provision of the data.